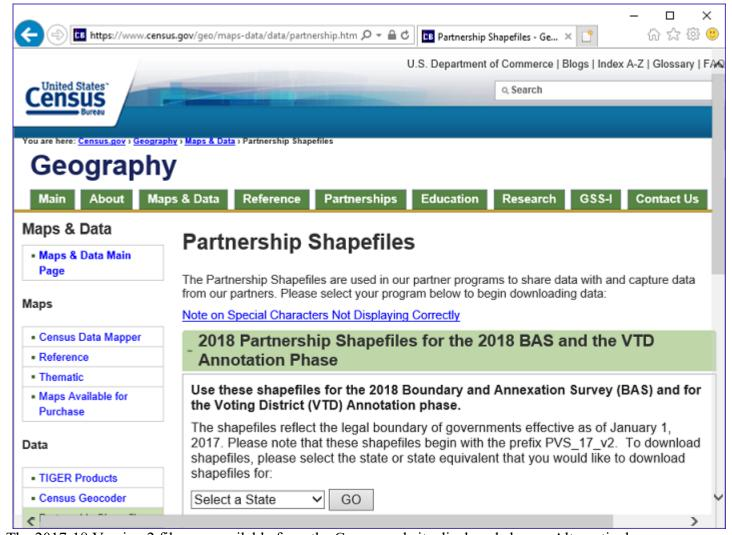
GeoElections News

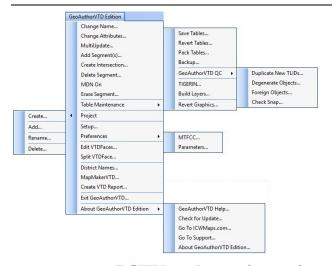
Dec 2017 ♦ Temple Terrace, FL ♦ www.icwmaps.com

VOL. 14 NO.5 - ★★★ \$.50

The New VTD Partnership Shapefiles Now Available



The 2017-18 Version 2 files are available from the Census website displayed above. Alternatively, one can go to ftp://ftp2.census.gov/geo/pvs/ and down load files from the FTP site. The easiest location for those interested in five or fewer files is https://www.census.gov/geo/maps-data/data/partnership.html.





Florida training session for GeoAuthorVTD Edition, 12/08/2017. Using the menus to the left and the functionality of Bing Aerials and reference files from shp, dwg, dgn, etc. makes any level of participation easier for the end-user.

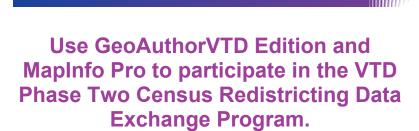
ICW, where imagination and geography converge.



International Computer Works, Inc.




Step up to greater speed and performance.



Pitney Bowes is teaming up with ICW to provide any participant in the US Census VTD Phase Two Program with a 90 day evaluation license of MapInfo Pro for use with GeoAuthorVTD Edition software from ICW. This marks the 3rd decade ICW has provided tools for the decennial data exchange programs offered by the US Census Bureau.



- Add missing features and correct feature names.
- Correct legal boundaries using the Face Split function, also for Landmark areas and Hydrography as needed.
- Define your VTDs to preserve block boundaries in the 2021 TIGER/Line Shapefiles.
- Add landmark areas and hydrography with ease.
- Get the most out of this once in a decade opportunity.



Contact ICW today to get started with your 90 day evaluation of MapInfo Pro.

"It all begins with the map."





Visit <u>www.icwmaps.com</u> or call 813-988-0434 today to obtain your free versions of GeoAuthorVTD Edition and 90 day license for MapInfo Pro. Be a participant in the VTD Phase Two Data Redistricting program offered by the US Census Bureau.

ICW, where imagination and geography converge.